Full Le Puy Camino





info@followthecamino.com +353 1 687 2144 +44 20 3411 0701 +1 877 778 1750 ©Follow the Camino - All Rights Reserved

YOUR CAMINO JOURNEY STARTS HERE

This travel plan provides a **day-by-day outline** of a sample trip, giving you a clear idea of what to expect. Keep in mind that this package can be fully **tailored** to your preferences. As a **2024 Traveler's Choice Award winner** on **TripAdvisor**, we're proud to be trusted by hundreds of travelers who praise our **seamless service**, expert **guidance**, and unforgettable **experiences**. Before you set off, take a moment to read some of their stories.



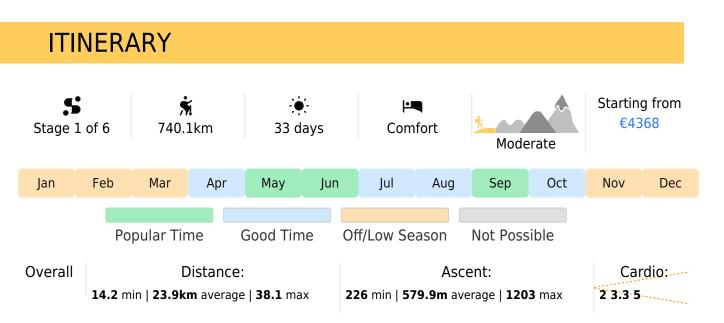
eviews from millions of Tripadvisor travellers place this winner in the top 10% worldwide.



*There is a Camino for everyone! Photos are for inspiration and may differ from your selected itinerary.

LARA K. LIZ F. Walking the french camino is one of Wonderful all round experience the best experiences of my life. Follow The Camino delivered on everything they promised with accomodation selection great I was a bit anxious before starting my Camino and transfer of luggage seamless. The actual walk but once I was into it , I had a brilliant time. walk was wonderful and matched or exceeded Follow the Camino planned my trip and my expectations. Wouldn't hesitate to use them everything went seamlessly , so all I had to do again for my next Camino. Loved it!!!! was concentrate on walking ! Il be back for sure. RANDY R. GRETA O. $\star \star \star \star$ **Follow the Camino Frances** Follow the Camino with an eighty The Camino Frances was the best vacation year old experience l've ever had. Fitness, new friends, Follow the Camino was excellent. Hotels and fantastic country. Highly recommended. included dinner and breakfast. Clean and good food. Luggage transfer seamless. Well done.

info@followthecamino.com | +353 16872144 | www.followthecamino.com Think before you print 💰 ©Follow the Camino - All Rights Reserved



Starting out surrounded by the Auvergne's green, dormant volcanoes, this first section of the Le Puy Camino runs through undulating landscapes. Passing over the Velay massif and the Gévaudan plateau, pilgrims stop in notable regional towns including Sauges before traversing light woodlands and hillside scrub before reaching Aumont-Aubrac, gateway to the mythic Aubrac high plateau.

Мар



Services

Included in this package

- ⊘ Bed & Breakfast
- ${igodot}$ Specially Hand-Picked Accommodation
- \bigcirc Our Holiday or Pilgrim Pack
- ⊘ 24/7 On-Call Support
- ⊘ Virtual Face-to-Face Pre-Departure Briefing

Add-On

- Premium Accommodation
- ⊕ Airport Pick-Up
- \oplus Additional Nights
- \oplus Dinners
- \oplus Luggage Transfers from Hotel to Hotel
- \oplus Day Tours to Local Sites of Interest

Not included: Flights/trains, Insurance, Drinks/Lunch



LE PUY EN VELAY

Le Puy-en-Velay is the historical starting point of the Via Podiensis, and this is where archbishop Gothescalk departed from, in 950 AD, to become the first ever pilgrim to reach the tomb of the apostle St James in Santiago de Compostela. Le Puy-en-Velay has always been an important sanctuary city as it is home to the mysterious Black Virgin, which has drawn pilgrims from all over Europe since the Middle Ages. But the appeal of Le-Puy-en-Velay goes beyond historical and cultural – the city also worth a visit for its picturesque location. Indeed, set between the Auvergne dormant volcanoes and the Rhone Alpes valley, the lively old city charms visitors with the great views it offers over the surrounding low mountains.



LE PUY EN VELAY -> SAINT PRIVAT DALLIER

Starting at the Notre-Dame du Puy Cathedral, modern pilgrims feel a certain emotion when walking down the stairs that have been the starting point of thousands of pilgrim journeys to Santiago for the last millennium. The day is spent through the rounded green mountains of the Velay massif, offering beautiful scenery all day long, before reaching Saint Privat D'Allier.



SAINT PRIVAT DALLIER -> SAUGUES

This is a short enough walk but the regula ascents and descents make it the most demanding stage of this first section. The rewarding side of this walk is that it offers wonderful views over the Velay massif and the Gévaudan plateau, and we also pass through picturesque villages and hamlets before arriving in Saugues.



SAUGUES -> LES FAUX

Today, we leave Saugues and its Tour des Anglais to continue up to reach Le Sauvage, a farm domain perched on top of a hill dating back to the times of the Knights Templars. The Camino then continues to enter the La Lozère département at the Saint-Roch Chapel and we conclude our day in Les Faux.



LES FAUX -> AUMONT-AUBRAC

From Les Faux, we reach Saint-Alban sur Limagnole and its Roman church. Then, it is a steep climb up to Grazieres-Mages. We then start our way down to the tiny village of Les Estrets through peaceful wood and farmlands. Finally, we reach Aumont-Aubrac, gateway to the mythic Aubrac high plateau.



AUMONT-AUBRAC -> NASBINALS

As we leave Aumont-Aubrac, we start our way towards the inspiring Aubrac high plateau, walking on walled tracks with endless flat grassland surrounding us. Typical Aubrac cows grazing there bring a hint of life between the sporadic sleepy villages and farmhouses. The walk ends up in Nasbinals, a charming village with a Romanesque church.



NASBINALS -> ST CHELY D'AUBRAC

Today, the Camino reaches one of its highest points as we climb up to 1,370m before walking down to the historic hamlet of Aubrac, a legendary stage on Via Podiensis. The whole walk between Nasbinals to Saint-Chély d'Aubrac is listed as UNESCO World Heritage site. This section, though challenging, is one of the most unique of any Camino.



ST CHELY D'AUBRAC -> ESPALION

Soon after crossing over the Saint-Chély Bridge, we leave behind the typical scenery of the Aubrac to enter chestnut and beech woods. After this, we enter more populated areas and we reach the mediaeval Saint-Come-d'Olt, often claimed to be one of the prettiest villages of France. It is then a nice stroll, climbing up a bit before getting down to the charming village of Espalion on the banks of the Lot River.



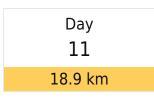
ESPALION -> GOLINHAC

Along the walk there are many well-preserved treasures from the past, part of the reasoning this whole are is on the UNESCO World Heritage site list. First, we head to the beautiful Romanesque church of Béssuéjouls and its upper chapel hidden in the 11th Century steeple. Then, we reach Estaing, a mediaeval village topped by an impressive castle. We then continue along the Lot River, before climbing up to Montégut. The Camino then runs through woods and countryside before reaching yet another pretty village, Golinhac.



GOLINHAC -> CONQUES

Countryside and peaceful woodland will be our backdrop all day long during this easy walk. We have some time to wander around the charming village of Espeyrac on the bank of the river and to admire the old castle in Sénergues. Finally, we arrive in Conques, one of the nicest towns on the whole Le Puy route, to rest for the evening!



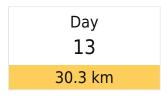
CONQUES -> DECAZEVILLE

Once across the UNESCO World Heritage bridge over the river Dourdou, the day starts with a steady climb up to the chapel of Sainte-Foy. We then continue through woodlands and green hills, through the village of Noailhac and Saint-Roch chapel before reaching Decazeville. Here, we will stop to stay the night.



DECAZEVILLE -> FIGEAC

As we leave the Aveyron region to enter Le Lot, we a change in the landscape and feel the influence of the Les Causses high plateaux as we approach Figeac. Between Montredon and Figeac, we also walk on a whole stretch listed as a UNESCO World Heritage site. Our destination for the night is Figeac, which has been recognised as one of the 18 Great Sites of Occitania, a historic region spanning the South of France and parts of Spain and Italy.



FIGEAC -> CAJARC

There are many ups and downs during this long walking day but it also means lots of beautiful views. Leaving the pretty town of Figeac, we quickly go up to the high plateaux. The rocky ground preserves the wilderness of the landscape, and dolmens, shepherds' stone shelters, and stone crosses are the only regular sights encountered. The leg of the Camino between Faycelles and Cajarc is listed by UNESCO as a World Heritage site. We eventually arrive in Carjac, a pretty village on the banks of Le Lot River.



CAJARC -> LIMOGNE EN QUERCY

Today is a peaceful walk as the Camino runs through the quiet woodland and farmland of La Causse. It is a relatively easy walk where we can take our time to admire the surrounding wildlife and to wander through scattered isolated hamlets. The small town of Limogne En Quercy is our stop for the night.



LIMOGNE EN QUERCY -> LALBENQUE

We continue our way through the natural park of Les Causses, mainly along flat forest tracks. More dolmens and old shepherds' shelters can be seen today and after a very pleasant and enjoyable walk, we arrive in Lalbenque. When you are looking for a meal in the town, why not try the local delicacy: the highly esteemed black truffle!



LALBENQUE -> CAHORS

Today again, the area covered by the Camino is part of the UNESCO World Heritage list. We will come across a good few 'caselles', the typical shepherds' stone shelters and we also pass through a scattered hamlets. As we approach Cahors, we can enjoy great views over the mediaeval town, before reaching the final destination of this section. Cahors is known for its fine gastronomy, including regional specialties of foie gras and truffles.



CAHORS -> MONTCUQ

We first climb up stone steps to Pech d'Angely from where we take a last look at Cahors down in the valley before continuing through the Causses, a limestone plateau. We will then pass through Labastide-Marnhac before reaching the charming village of Lascabanes and its flower-decorated houses. Then, we continue the walk to Montcuq.

Day 18	
14.2 km	

MONTCUQ -> LAUZERTE

The route we follow today goes up and down hills all the way to Lauzerte. We start seeing less woodland and more farmland and cultivated crop fields, until we reach the beautiful village of Lauzerte with its ancient raised dovecote and Saint-Sernin church.

Day 19	
24.6 km	

LAUZERTE -> MOISSAC

This is one of the easiest walking days as there is no particular difficulty regarding the terrain itself. We walk through the quiet countryside, between crop fields, woodland, and vines. We finish this stage in Moissac, home to UNESCO World Heritage Saint-Pierre Abbey.



MOISSAC -> AUVILLAR

The Camino follows the water all day as we first start walking on towpaths along the Tarn River until the Lock of Espagnolette. We then continue towards the villages of Boudou and Malause, before being back on ancient towpaths, this time along the Canal of Golfech. The last effort of the day, to climb up the steep street when we enter Auvillar, is rewarded by views of the picturesque cobblestone plaza with its ancient circular open hall and arcades.



AUVILLAR -> LECTOURE

Today we leave the Le Lot region to enter Le Gers and its rich agricultural lands. The walk also passes through charming villages such as Flamarens or Miradoux before ending in Lectoure, an old fortified town with an impressive cathedral. We will stop here for the night.



LECTOURE -> CONDOM

Leaving Lectoure, we head down to the river Le Gers which we cross over before continuing through the countryside. We then reach the village of Marsolan and its Romanesque church. It is then a very enjoyable stroll between woodland and open countryside until we reach La Romieu and its UNESCO World Heritage collegiate church.



CONDOM -> MONTREAL DU GERS

Today is a relatively short day. While the first half is mainly spent on dirt tracks through the gently undulating countryside dotted with lakes and streams, the second half brings us into direct contact with history. Indeed, passing by Larresingle (known as 'the little Carcassonne'), lovers of fold stone buildings will be bowled over. Finally, we arrive in Montreal du Gers and its timber houses, the proud home of the biggest vineyard of Armagnac, the famous brandy in the region.



MONTREAL DU GERS -> EAUZE

From Montreal du Gers, the Via Podiensis heads south towards Eauze. The first 8km are spent between countryside and vineyards, and the first hamlet we cross is Lamothe. The Camino then runs through the quiet vineyards and countryside of Armagnac. The walk ends up on Place d'Armagnac in Eauze, another beautiful village and the official capital of Armagnac since 1802!

Day 25	
19.7 km	

EAUZE -> NOGARO

We continue through the vineyards of Armagnac to reach the pretty town of Manciet, a historical point on the Camino as this is where, in the Middle Ages, Pilgrims coming from Auch met those walking on theVia Podiensis or Le Puy route and consequently started using the Le Puy trail more regularly. The route then runs through the countryside and at the end of the day we arrive in Nogaro.



NOGARO -> AIRE SUR L'ADOUR

Today, the Landes influence is more and more obvious as vines become rarer and pine trees start to appear in their place. We start our day mainly walking through cereal fields. The day is also punctuated with some of the prettiest villages and hamlets of the entire section, such as Lanne-Soubiran and Barcelonne-du-Gers. At the end of the walk, we enter Les Landes département in another charming town rich in history: Aire-sur-L'Adour.



AIRE SUR L'ADOUR -> ARZACQ ARRAZIGUET

As the kick-off to the final section of the Via Podiensis or Le Puy Route, we spend our first day walking through the Les Landes département and its crop fields. Cultivated landscapes are dotted with hamlets with different ancient buildings, from well-conserved stone chapels to washhouses. This first day is demanding, mostly because of its length rather than the difficulty of the terrain.



ARZACQ ARRAZIGUET -> ARTHEZ EN BEARN

The beauty of the route today lies in the lovely paths taken along hillsides from where, from time to time, we can see a steeple reaching up to the sky from the valley below. The route runs through the rounded hills, passing by numerous villages and old churches such as in Luvigny, Larreule, or Caubin.

Day 29	
31.5 km	

ARTHEZ EN BEARN -> NAVARRENX

Today is a long day going through the attractive undulating countryside of the Le Bearn area. After crossing over the river Gave de Pau, there are a few long uphill stretches which add some difficulty to this stimulating walk. One of the best rewards of the day comes after the uphill, when arriving in Navarrenx, a beautiful fortified city which was the first bastioned city of France.



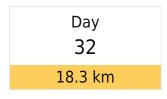
NAVARRENX -> SAINT PALAIS

Soon after Navarrenx, we find ourselves walking through the countryside and attractive woodland. Then we reach Lichos, marking the entrance of the Camino into the Basque Country. Passing via the village of Aroue, we continue our way up and down with the Pyrenees getting closer and closer with each step. Finally, we reach the town of Saint-Palais.



SAINT PALAIS -> LARCEVEAU

This is another incredible walk, passing through very few villages but offering beautiful views all the way. Walking through the peaceful countryside, we gradually make our way up to the Chapel of Soyarce with its wonderful views over the Pyrenees. We pass the typical village of Ostabat and continue to Larceveau, our destination for the evening.



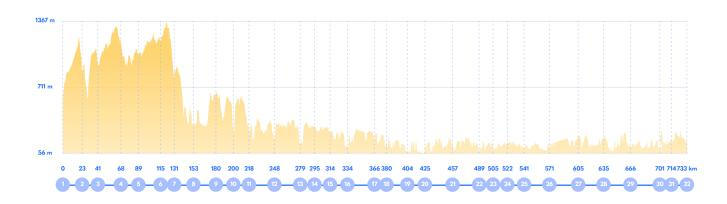
LARCEVEAU -> SAINT JEAN PIED DE PORT

The last day of the final section of Via Podiensis runs through the hilly countryside of the Basque Country, with its grazing sheep and red-roofed houses. The Camino goes up and down all day long, offering great views over the verdant countryside and passing through villages with typical Basque names like Bastida Xoko, Utxiat or Bussunaritz. The journey ends up in the beautiful mediaeval Saint-Jean-Pied-de-Port, at the foothills of the Pyrenees and the starting point of the French Way to Santiago de Compostela.



SAINT JEAN PIED DE PORT

After breakfast, we bid you farewell. If you wish to continue and experience crossing over the Pyrenees on the Camino, have a look at the start of our French Way route, from Saint-Jean-Pied-de-Port to Pamplona. You can also stay overnight in Saint-Jean-Pied-de-Port and explore what this beautiful town has to offer itself.



Elevation Chart

NOTES & QUESTIONS FOR MY CAMINO PLANNER

We know that planning your Camino is a personal journey, and we want to make sure everything is just right for you. Use this space to **jot down your thoughts, questions, and preferences.** Here are some ideas to discuss with your Camino planner:

- Are the daily distances suitable for me, or should I split them into shorter walking days?
- Where would you recommend taking a rest day?
- Would I like to add a tour or special experience along the way?
- Do I need transfers to and from the airport?
- Are there any accommodations I would like to upgrade?
- Would I like luggage transfers for lighter walking days?
- Are there any dietary preferences or special requests I should mention?

Feel free to write down any other thoughts or questions below:

Your Camino planner is here to help make your journey as smooth and enjoyable as possible!

ABOUT US

At Follow the Camino, we are re not just a tour operator; we are **passionate Camino enthusiasts** who have been guiding pilgrims **since 2007** As the firs tour operator in Ireland to coordinate walks on the Camino de Santiago, we offer unrivaled expertise in designing **life-changing adventures.**

Don't hesitate to contact us at info@followthecamino.com to request your **personalized** itinerary. We can add rest days or split days to suit your pace, as well as include special day tours or unique activities to **enhance your Camino experience** Let us help you create the perfect journey tailored to your needs!

START PLANING NOW

the

H

6

info@followthecamino.com | +353 16872144 | www.followthecamino.com

Follow us on **f** O 🔀 🖸 🗟 🖗 in